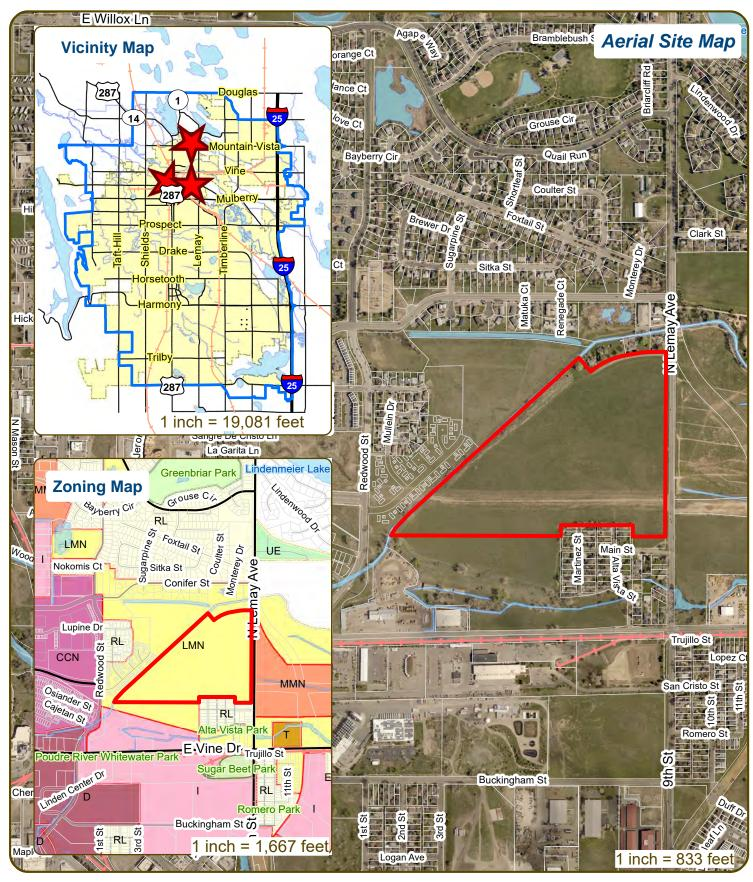
Conceptual Review Agenda

Schedule for 01/21/21

Meetings hosted via Zoom Web Conferencing

Thursday, January 21, 2021					
Time	Project Name	Applicant Info	Project Description		
9:15	Northfield Affordable Housing CDR210004	Kuhl Brown 303-830-3470 kuhl.brown@mercyhousing.org	This is a request to develop 84 affordable multifamily dwelling units on 6.5 acres of the Northfield project at the future southeast corner of Suniga Dr and Redwood St (parcel # 9701400002). The proposal includes approximately 178 vehicle parking spaces. Future access to the site will be from Suniga Rd to the north and Steely Dr to the east/west. The property is within the Low Density Mixed-Use (LMN) zone district and is subject to Planning & Zoning Board (Type 2) Review.	Planner: Kai Kleer Engineer: Spencer Smith DRC: Todd Sullivan	
10:15	Odell North Parking Lot Expansion CDR210005	Mike McBride 970-402-0439 mike@mcbridela.com	This is a request to expand the existing parking area for Odell Brewing Company as well as construct an additional parking area on the parcel to the north (parcel # 9712100042). Future development of the parcel would potentially include townhome dwellings. The proposed parking area includes approximately 74 parking spaces. The site is north of E Lincoln Ave and would be accessed via Lincoln Ave to the south and 3rd St to the west. The site is within Downtown (D) and Industrial (I) zone district and is subject to Planning and Zoning Board (Type 2) Review.	Planner: Jason Holland Engineer: Morgan Stroud DRC: Tenae Beane	
11:15	1142 W Prospect Rd Single-Family Detached & Attached Dwellings CDR210006	Steve Dim 970-481-4979 steve@clearperceptions.com	This is a request to develop a single-family detached dwelling, and seven single-family attached dwellings at 1142 W Prospect Rd (parcel # 9715418011). Access to the dwellings will be from W Prospect Rd to the south. The property is within the Low Density Mixed-Use (LMN) zone district and is subject to Administrative (Type 1) Review.	Planner: Clark Mapes Engineer: Marc Virata DRC: Brandy Bethurem Harras	

Suniga Dr & Redwood St Multi-Family Dwellings



These map products and all underlying data are developed for use by the City of Fort Collins for its internal purposes only, and were not designed or intended for general use by members of the public. The City makes no representation or warranty as to its accuracy, timeliness, or completeness, and in particular, ascuracy in labeling or displaying dimensions, contours, property boundaries, or placement of location of any map features thereon. THE CITY OF FORT COLLINS MAKES NO WARRANTY OF MERCHANTABILITY OR WARRANTY FOR FITNESS OF USE FOR PARTICULAR PURPOSE, EXPRESSED OR IMPLIED, WITH RESPECT TO THESE MAP PRODUCTS OR THE UNDERLYING DATA. Any users of these map products, map applications, or data, accepts same AS IS, WITH ALL FAULTS, and assumes all responsibility of the use thereof, and further covenants and agrees to hold the City harmless from and against all damage, loss, or liability arising from any use of this map product, in consideration of the City's having made this information available. Independent verification of all data contained herein should be obtained by any users of these products, or underlying data. The City disclaims, and shall not be held liable for any and all damage, loss, or liability, whether direct, indirect or consequential, which raises or may arise from those map nordicts or the use thereof by any reserson or entity.







Development Review Guide - STEP 2 of 8

CONCEPTUAL REVIEW: APPLICATION

General Information

change?

All proposed development projects begin with Conceptual Review. Anyone with a development idea can schedule a Conceptual Review meeting to get feedback on prospective development ideas. At this stage, the development idea does not need to be finalized or professionally presented. However, a sketch plan and this application must be submitted to City Staff prior to the Conceptual Review meeting. The more information you are able to provide, the better feedback you are likely to get from the meeting. Please be aware that any information submitted may be considered a public record, available for review by anyone who requests it, including the media. The applicant acknowledges that they are acting with the owner's consent.

Conceptual Reviews are scheduled on three Thursday mornings per month on a "first come, first served" basis and are a free service. One 45 meeting is allocated per applicant and only three conceptual reviews are done each Thursday morning. A completed application must be submitted to reserve a Conceptual Review time slot. Complete applications and sketch plans must be submitted to City Staff on Thursday, no later than end of day, two weeks prior to the meeting date. Application materials must be e-mailed to currentplanning@fcgov.com. If you do not have access to e-mail, other accommodations can be made upon request.

At Conceptual Review, you will meet with Staff from a number of City departments, such as Community Development and Neighborhood Services (Zoning, Current Planning, and Development Review Engineering), Light and Power, Stormwater, Water/Waste Water, Advance Planning (Long Range Planning and Transportation Planning) and Poudre Fire Authority. Comments are offered by staff to assist you in preparing the detailed components of the project application. There is no approval or denial of development proposals associated with Conceptual Review. At the meeting you will be presented with a letter from staff, summarizing comments on your proposal.

BOLDED ITEMS ARE REQUIRED *The more info provided, the more detailed your comments from staff will be. Contact Name(s) and Role(s) (Please identify whether Consultant or Owner, etc)						
Business Name (if applicable)						
Phone Number	ımberEmail Address					
Site Address or Description (parc	el # if no address)					
Description of Proposal (attach ad	dditional sheets if necessary)					
Total Building Square Footage	S.F. Number of Stories	Lot Dimensions				
Age of any Existing Structures _						
Info available on Larimer County's V If any structures are 50+ years old, g	Vebsite: http://www.co.larimer.co.us/as good quality, color photos of all sides o	sessor/query/search.cfm of the structure are required for conceptual.				
Is your property in a Flood Plain?	? □ Yes □ No If yes, then at wha	it risk is it?				
Info available on FC Maps: http://gis	sweb.fcgov.com/redirect/default.aspx?la	ayerTheme=Floodplains.				
Increase in Impervious Area (Approximate amount of additional b	ouilding, pavement, or etc. that will cove	S.F. er existing bare ground to be added to the site)				
(buildings, landscaping, parking/driv wetlands, large trees, wildlife, canals	urrounding land uses, proposed use(s), e areas, water treatment/detention, dra s, irrigation ditches), utility line locations	, existing and proposed improvements inage), existing natural features (water bodies, s (if known), photographs (helpful but not drain now? Will it change? If so, what will				

City of Fort Collins

Department of Planning and Development

Concept Level Review

Applicant: Mercy Housing

Project: TBD Northfield – Affordable

(Please Reference Ft. Collins Planning Project PDP180011: Northfield Filing 1 Expanded) Larimer County Assessor Parcel # 9701400002 – 6.5 acres TBD SEC Suniga Dr. & Redwood St.

Mercy Housing is proposing in conjunction with Land Mark Homes's Northfield Filing 1 PDP, to acquire approximately 6.5 acres of the entire filing acreage be designated for affordable deed-restricted multifamily housing within larger development planned by Land Mark Homes. The attached site maps show the parcel under consideration.

It is anticipated that Mercy's development is going to be a major amendment to the approved Northfield PDP.

<u>Density:</u> Applicant has initially spoken with Northfield PE and City of Ft Collins Planner Pete Wray. Conceptually Developer has path toward increasing the proposed multifamily units at the property to 84 units. Based on the entire Northfield Filing Density calculations, the affordable parcel would technically allow up to approximately 140 units to balance the site's underlying zoning L-M-N. We will present the density calculations for the CRT.

<u>Concept /Sketch Plan</u>: Applicant has retained Ian Shuff with Alm2s Architecture to provide initial sketch plan for the site (attached) that shows basic alignment of proposed multifamily buildings. Mercy intends to provide family housing for individuals and families earning an average of below 60% Area Median Income.

Seven (7) two and three story walk-up apartments, slab on grade with two distinct building types. 12 units/building – 84 units in total. Current bedroom configuration is 22 one-bedrooms, 44 two-bedrooms and 18 three-bedrooms. Project provides 178 parking spaces (162 required by L-M-N zoning requirements) (see attached Parking Ratio calculation on attached).

Mercy anticipates the residential buildings will be closely aligned in architectural character to Land Mark Home's stacked product north of Suniga.

There will be a on-site property staff office/leasing center and community clubhouse within a approximately 2,000 SF single story auxiliary building (shown on site plan) and playground.

Utilities / Access

The attached concept plan shows a central entrance to the property off Suniga with hammerheads and the west and east ends. Applicant and Architect are aware that for EMS/Fire – one of the hammer heads show may need to connect with Suinga for required circulation.

Applicant understands that water, sanitary and power will be located in the ROW under the new extension of Suniga to the east per the approved PDP. It will be Mercy Housing's responsibility to bring the off-site utilities into our site for property service.

Impervious/ Storm Drainage

The site will provide on-site filtration for storm and drain into the out lot directly adjacent to the east of the property.







BACK ELEVATION SCALE: 1/8" = 1'-0"



FRONT ELEVATION









SIDE ELEVATION A



SIDE ELEVATION B



MERCY HOUSING - NORTHFIELD

01/07/2021

BUILDING A ELEVATIONS

1942



BACK ELEVATION



FRONT ELEVATION









SIDE ELEVATION A



SIDE ELEVATION B

SCALE: 1/8" = 1'-0"



MERCY HOUSING - NORTHFIELD

01/07/2021



BACK ELEVATION SCALE: 1/8" = 1'-0"



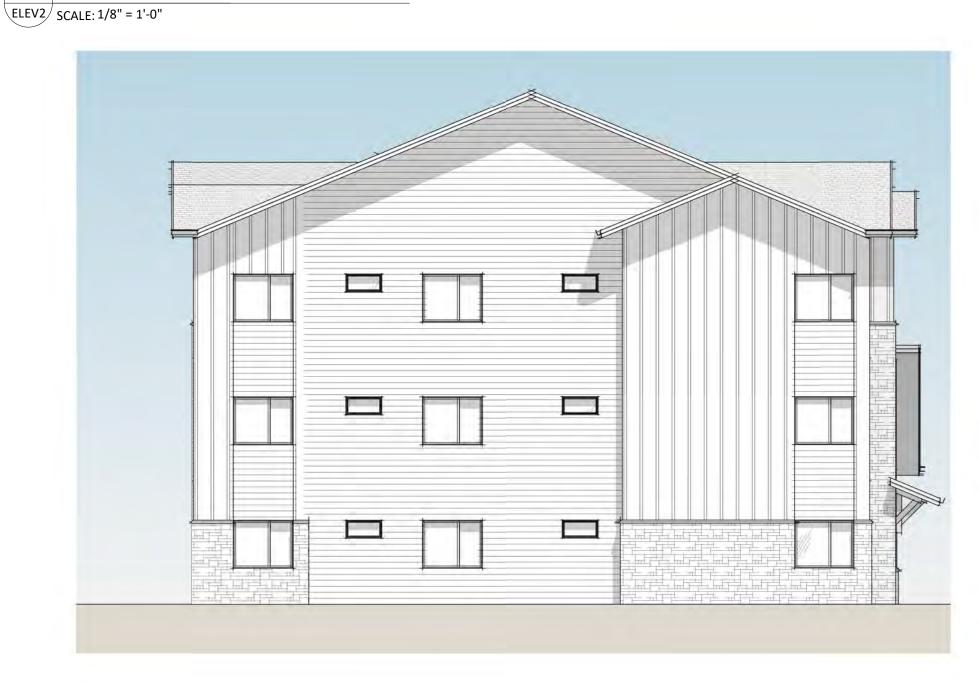
FRONT ELEVATION







SIDE ELEVATION A



SIDE ELEVATION B



MERCY HOUSING - NORTHFIELD



BIRD'S EYE VIEW LOOKING FROM THE WEST









VIEW LOOKING WEST ALONG SUNIGA DRIVE



VIEW LOOKING EAST FROM PARKING





VIEW LOOKING EAST ALONG SUNIGA DRIVE



VIEW LOOKING WEST FROM PARKING

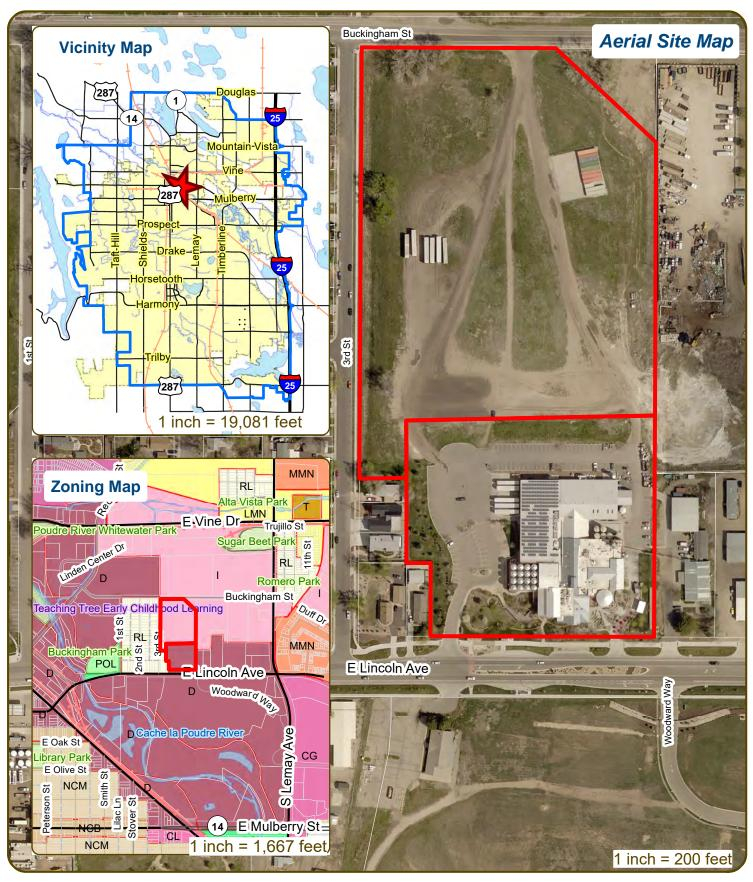
MERCY HOUSING - NORTHFIELD

01/07/2021

PERSPECTIVES

1942

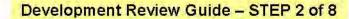
Odell North Parking Lot Expansion



These map products and all underlying data are developed for use by the City of Fort Collins for its internal purposes only, and were not designed or intended for general use by members of the public. The City makes no representation or warranty as to its accuracy, timeliness, or completeness, and in particular, its accuracy in labeling or displaying dimensions, contours, property boundaries, or placement of location of any map features thereon. THE CITY OF FORT COLLINS MAKES NOW WARRANTY OF MERCHANTABILITY OR WARRANTY FOR FITNESS OF USE FOR PARTICULAR PURPOSE, EXPRESSED OR IMPLIED, WITH RESPECT TO THESE MAP PRODUCTS OR THE UNDERLYING DATA. Any users of these map products, map applications, or data, accepts same AS IS, WITH ALL FAULTS, and assumes all responsibility of the use thereof, and further covenants and agrees to hold the City harmless from and against all damage, loss, or liability arising from any use of this map product, in consideration of the City having made this information available. Independent verification of all data contained herein should be obtained by any users of these products, or underlying data. The City disclaims, and shall not be held liable for any and all damage, loss, or liability, whether direct, indirect, or consequential, which arises or may arise from these map products or the use thereof by any person or entity.









CONCEPTUAL REVIEW: APPLICATION

General Information

All proposed development projects begin with Conceptual Review. Anyone with a development idea can schedule a Conceptual Review meeting to get feedback on prospective development ideas. At this stage, the development idea does not need to be finalized or professionally presented. However, a sketch plan and this application must be submitted to City Staff prior to the Conceptual Review meeting. The more information you are able to provide, the better feedback you are likely to get from the meeting. Please be aware that any information submitted may be considered a public record, available for review by anyone who requests it, including the media. The applicant acknowledges that they are acting with the owner's consent.

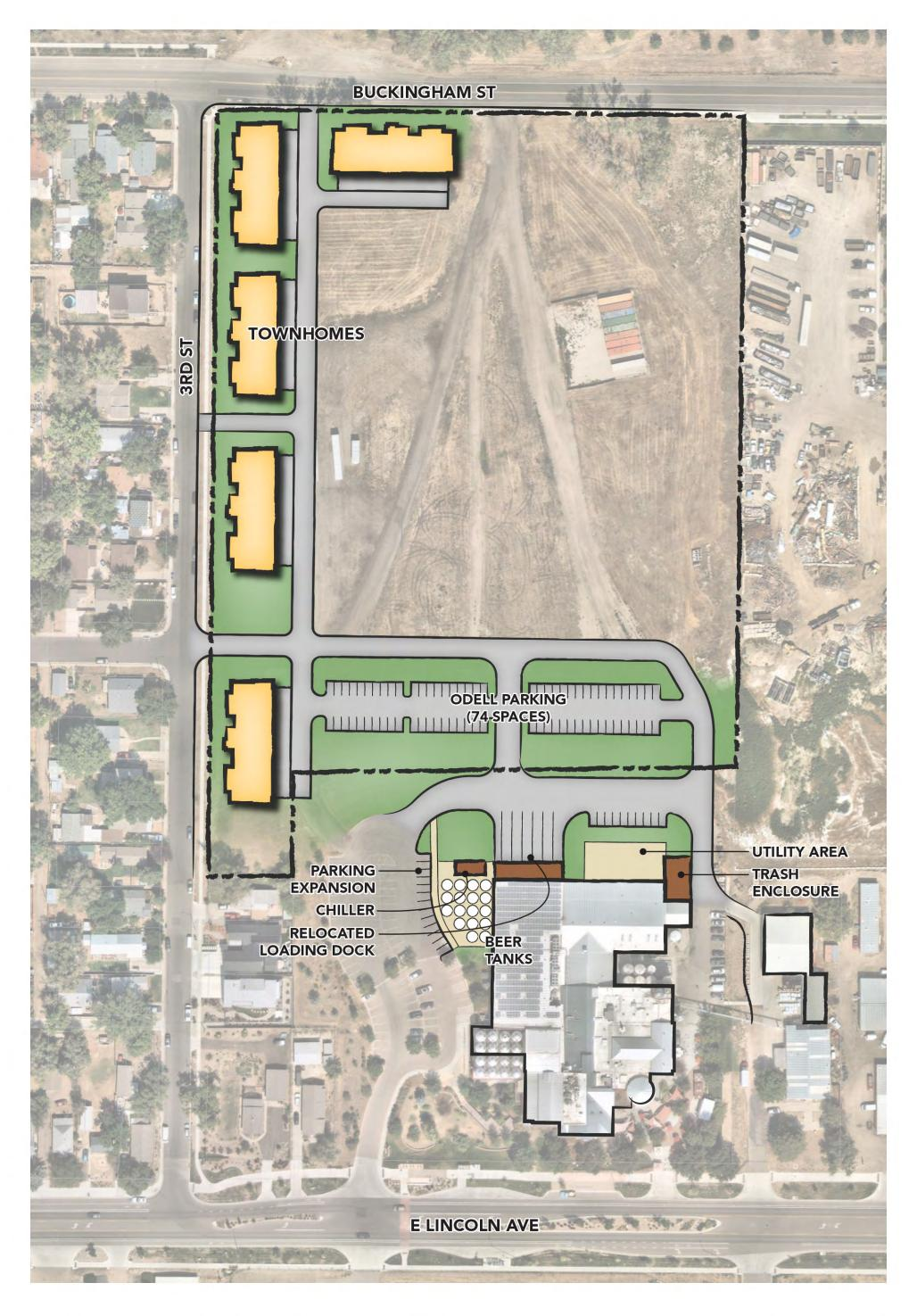
Conceptual Reviews are scheduled on three Thursday mornings per month on a "first come, first served" basis and are a free service. One 45 meeting is allocated per applicant and only three conceptual reviews are done each Thursday morning. A completed application must be submitted to reserve a Conceptual Review time slot. Complete applications and sketch plans must be submitted to City Staff on Thursday, no later than end of day, two weeks prior to the meeting date. Application materials must be e-mailed to currentplanning@fcgov.com. If you do not have access to e-mail, other accommodations can be made upon request.

At Conceptual Review, you will meet with Staff from a number of City departments, such as Community Development and Neighborhood Services (Zoning, Current Planning, and Development Review Engineering), Light and Power, Stormwater, Water/Waste Water, Advance Planning (Long Range Planning and Transportation Planning) and Poudre Fire Authority.

Comments are offered by staff to assist you in preparing the detailed components of the project application. There is no approval or denial of development proposals associated with Conceptual Review. At the meeting you will be presented with a letter from staff, summarizing comments on your proposal. *BOLDED ITEMS ARE REQUIRED* *The more info provided, the more detailed your comments from staff will be.* Contact Name(s) and Role(s) (Please identify whether Consultant or Owner, etc) ___ Brendan McGiveny, Owner - Mike McBride, Consultant Business Name (if applicable) Odell Brewing Company Your Mailing Address 2339 Spruce Creek Drive Phone Number 970-402-0438 Email Address Mike@McBrideLA.com Site Address or Description (parcel # if no address) 800 E Lincoln Ave Description of Proposal (attach additional sheets if necessary) _ Relocating the truck docks to the north side of the building. Potential expansion of beer tanks on west side. Proposed Use Industrial Existing Use Industrial Total Building Square Footage ______ S.F. Number of Stories _____ Lot Dimensions _____ Age of any Existing Structures Info available on Larimer County's Website: http://www.co.larimer.co.us/assessor/query/search.cfm If any structures are 50+ years old, good quality, color photos of all sides of the structure are required for conceptual. Is your property in a Flood Plain? □ Yes ■ No If yes, then at what risk is it? Info available on FC Maps: http://gisweb.fcgov.com/redirect/default.aspx?layerTheme=Floodplains. Increase in Impervious Area 10,000 sf (Approximate amount of additional building, pavement, or etc. that will cover existing bare ground to be added to the site)

Suggested items for the Sketch Plan:

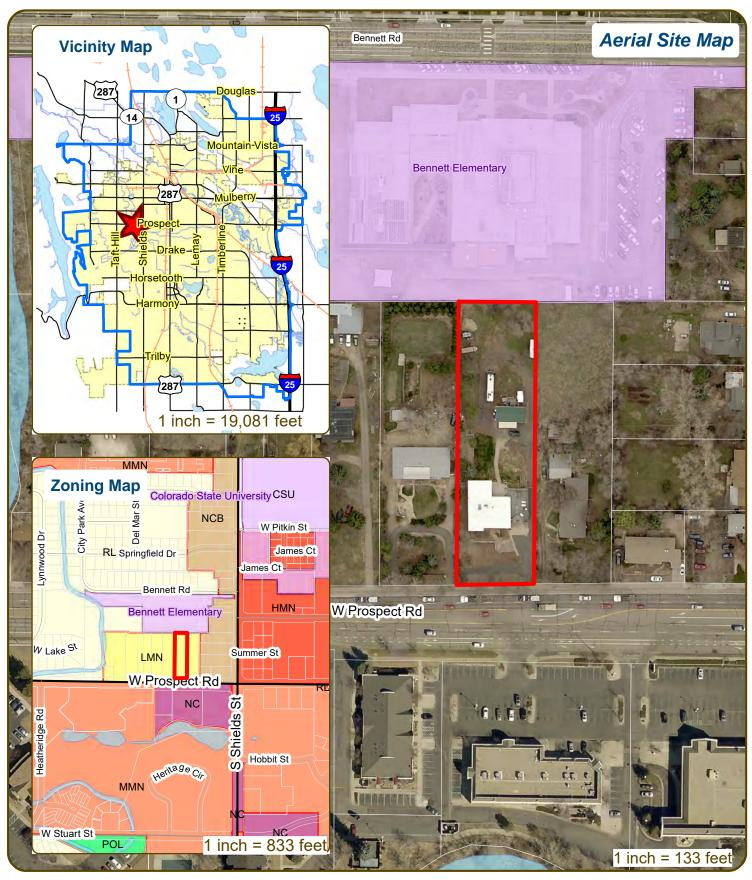
Property location and boundaries, surrounding land uses, proposed use(s), existing and proposed improvements (buildings, landscaping, parking/drive areas, water treatment/detention, drainage), existing natural features (water bodies, wetlands, large trees, wildlife, canals, irrigation ditches), utility line locations (if known), photographs (helpful but not required). Things to consider when making a proposal: How does the site drain now? Will it change? If so, what will change?







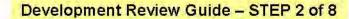
1142 W Prospect Rd SF Detached & Attached Dwellings



These map products and all underlying data are developed for use by the City of Fort Collins for its internal purposes only, and were not designed or intended for general use by members of the public. The City makes no representation or warranty as to its accuracy, timeliness, or completeness, and in particular, its accuracy in labeling or displaying dimensions, contours, property boundaries, or placement of location of any map features thereon. THE CITY OF FORT COLLINS MAKES NO WARRANTY OF MERCHANTABILITY OR WARRANTY FOR FITNESS OF USE FOR PARTICULAR PURPOSE, EXPRESSED OR IMPLIED, WITH RESPECT TO THESE MAP PRODUCTS OR THE UNDERLYING DATA. Any users of these map products, map applications, or data, accepts same AS IS, WITH ALL FAULTS, and assumes all responsibility of the use thereof, and further covenants and agrees to hold the City harmless from and against all damage, loss, or liability arising from any use of this map product, in consideration of the City's having made this information available. Independent verification of all data contained herein should be obtained by any users of these products, or underlying data. The City disclaims, and shall not be held liable for any and all damage, loss, or liability, whether direct, indirect, or consequential, which arises or may arise from these map products or the use thereof by any person or entity.









CONCEPTUAL REVIEW: APPLICATION

General Information

change?

All proposed development projects begin with Conceptual Review. Anyone with a development idea can schedule a Conceptual Review meeting to get feedback on prospective development ideas. At this stage, the development idea does not need to be finalized or professionally presented. However, a sketch plan and this application must be submitted to City Staff prior to the Conceptual Review meeting. The more information you are able to provide, the better feedback you are likely to get from the meeting. Please be aware that any information submitted may be considered a public record, available for review by anyone who requests it, including the media. The applicant acknowledges that they are acting with the owner's consent.

Conceptual Reviews are scheduled on three Thursday momings per month on a "first come, first served" basis and are a free service. One 45 meeting is allocated per applicant and only three conceptual reviews are done each Thursday morning. A completed application must be submitted to reserve a Conceptual Review time slot. Complete applications and sketch plans must be submitted to City Staff on Thursday, no later than end of day, two weeks prior to the meeting date. Application materials must be e-mailed to currentplanning@fcgov.com. If you do not have access to e-mail, other accommodations can be made upon request.

At Conceptual Review, you will meet with Staff from a number of City departments, such as Community Development and Neighborhood Services (Zoning, Current Planning, and Development Review Engineering), Light and Power, Stormwater,

Water/Waste Water, Advance Planning (Long Range Planning and Transportation Planning) and Poudre Fire Authority. Comments are offered by staff to assist you in preparing the detailed components of the project application. There is no approval or denial of development proposals associated with Conceptual Review. At the meeting you will be presented with a letter from staff, summarizing comments on your proposal. *BOLDED ITEMS ARE REQUIRED* *The more info provided, the more detailed your comments from staff will be.* Contact Name(s) and Role(s) (Please identify whether Consultant or Owner, etc) _ Steve Dim - Owner Business Name (if applicable) Your Mailing Address 1142 West Prospect Road, Fort Collins, CO 80526 Phone Number 970-481-4979 Email Address steve@clearperceptions.com Site Address or Description (parcel #if no address) 1142 West Prospect Road, Fort Collins, CO 80526 Description of Proposal (attach additional sheets if necessary) Move location of primary residence and add residential rental units. Proposed Use Primary residence with residential rentals Existing Use Primary residence S.F. Number of Stories ____ Lot Dimensions 105' x 390' Total Building Square Footage _____ Age of any Existing Structures 1946 Main House & 2005 Outbuilding Info available on Larimer County's Website: http://www.co.larimer.co.us/assessor/query/search.cfm If any structures are 50+ years old, good quality, color photos of all sides of the structure are required for conceptual. Is your property in a Flood Plain? □ Yes ■ No If yes, then at what risk is it? __ Info available on FC Maps: http://gisweb.fcgov.com/redirect/default.aspx?layerTheme=Floodplains. Increase in Impervious Area (Approximate amount of additional building, pavement, or etc. that will cover existing bare ground to be added to the site) Suggested items for the Sketch Plan: Property location and boundaries, surrounding land uses, proposed use(s), existing and proposed improvements (buildings, landscaping, parking/drive areas, water treatment/detention, drainage), existing natural features (water bodies,

wetlands, large trees, wildlife, canals, irrigation ditches), utility line locations (if known), photographs (helpful but not required). Things to consider when making a proposal: How does the site drain now? Will it change? If so, what will

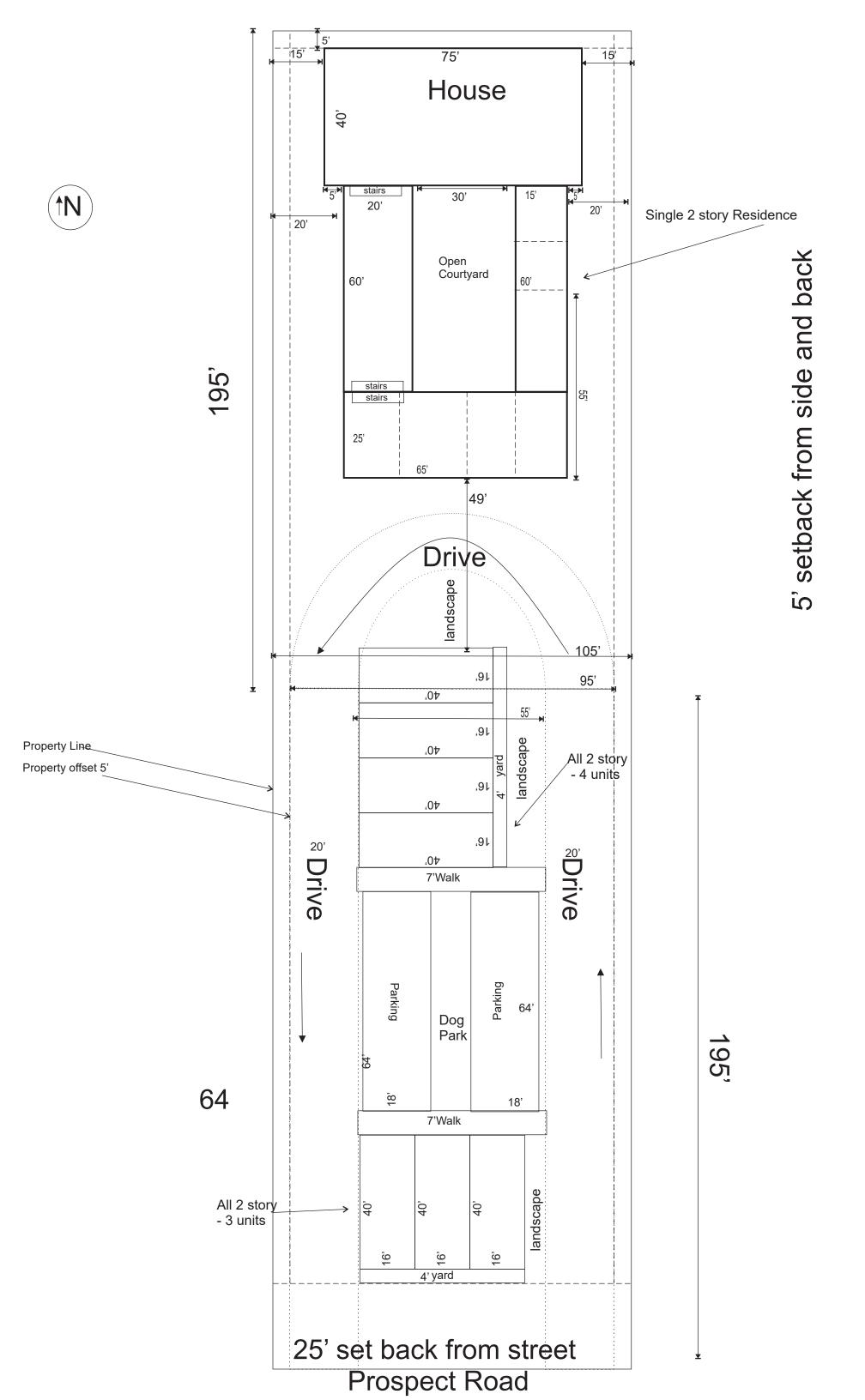
CONCEPTUAL REVIEW – PROPOSAL SUMMARY 1142 W. PROSPECT ROAD

The goal of this development is to provide ourselves with a new home in our current Midtown location and to provide best use of our land by adding community housing.

We have lived at 1142 W. Prospect Rd. for 20 years now and we love our location. We feel this modification will allow us to thrive at our current location, supporting our home based business and offering housing options to the community.

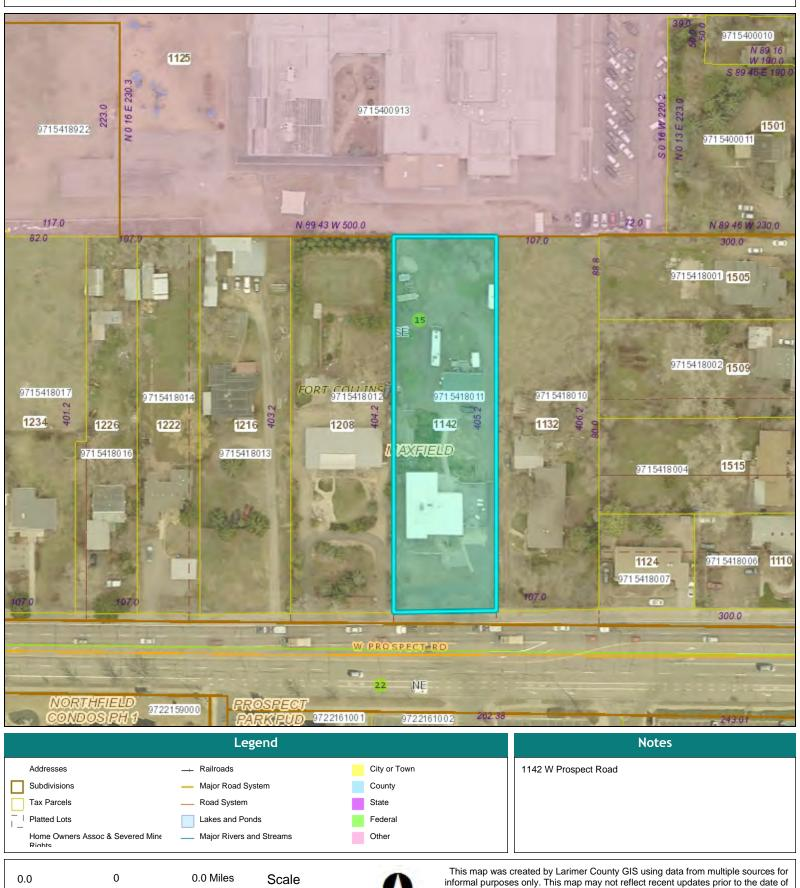
This development should happen in 4 phases:

- 1. Build our new home on the northern end of our property
 - a. 1-2 years out
 - b. Build beginning of drive
- 2. Remove current Outbuilding
 - a. 1-2.5 years out
- 3. Build out Southern building (3 Units)
 - a. With parking area
 - b. 3-4 years out
- 4. Build Middle building (4 Units)
 - a. Finishing parking areas
 - b. Finish drives
 - c. 4-5 years out





Larimer County Web Map



1:1,200

Date Prepared: 10/13/2020 9:23:14 AM

printing. Larimer County makes no warranty or guarantee concerning the

completeness, accuracy, or reliability of the content represented.